

FURUNO

RD-33

REMOTE DISPLAY



The new, intuitive graphic remote display lets you easily view the data you need.

The RD-33 is a navigational data organizer that allows the operator to select the perfect way to display data from interfaced equipment such as GPS, chartplotter, radar, fish finder, autopilot, instruments and other sensors including engine information.

The high contrast, color 4.3" LCD may be installed in a compact space, remote from its sources. The screen is impressively bright, remarkably crisp and easy to read.

Various display modes are available including Speedometer, Highway and Text. The text mode presents up to six of the most necessary types of data. The display layout can be customized for your specific needs.

This versatile product can also be added to a NavNet 3D and TZtouch system, displaying a variety of navigation data from the CAN bus network.



- ▶ 4.3" "Sunlight Viewable" color LCD (Brightness: 700 at typical)
- Enhanced data legibility thanks to large characters and ligh resolution display
- Customizable display format from Full-screen to a 6-way split screen presentation
- Supports both CAN bus and NMEA0183 interfaces
- Two independent CAN bus input and output ports incorporated for daisy chain networking
- Internal NMEA0183/CAN bus conversion capability available
- Simultaneous alarm monitoring capabilities for the following data:

Water Temp/Depth/Speed/Arrival/Anchor/XTE/Trip/Odometer/Timer and Countdown Timer/Roll & Pitch/Wind Speed/Wind Direction/Battery











Display a Variety of Information —

The RD-33 accepts a wide variety of navigation data and displays them in numerical and graphic formats. You may freely select and arrange which data is displayed on the screen. Furthermore, seven patterns of customized display settings can be stored in the memory to give speedy access and convenience while onboard.

Data Displayed

Depth

Depth

Speed

Speed Through Water, Maximum /Average Speed Through Water, Speed Over Ground, Maximum/Average Speed Over Ground, Velocity Made Good, Trip, Odometer

Timer

Stopwatch, Timer

Wind

Wind Speed, Maximum True Wind Speed, Wind Angle, Low Apparent Wind Angle, High Apparent Wind Angle, Beaufort Wind, Ground Wind

Heading

Heading, Heading Average, Locked Heading, Next Tack, Course Over Ground, Course Made Good, Distance Made Good, Rate Of Turn

Navigation

Bearing, Locked Bearing, Range to Destination, Cross Track Error, Waypoint No., Waypoint Name, Position, Course Over Ground, Speed Over Ground, Satellites, Roll/Pitch, Roll, Pitch, Destination, Estimated Time of Arrival, Time, ETA Date, Time Difference, Laylines

Environment

Voltage, Time, Date, Water Temperature, Air Temperature, Air Pressure, Humidity, Wind Chill, Dew Point

Autopilot

Rudder Angle

Engine

Fuel Information, Fuel Rate, Engine RPM, Engine Trim, Boost, Engine Temperature, Engine Hours, Oil Press, Oil Temperature, Coolant, Engine Load

Fishery

Current Speed, Current Direction

Graphic Display Styles –

The RD-33 features a visually appealing fresh new look, combining easy access with user functionality. Thanks to the bright, high-resolution LCD, the RD-33 provides an easy-to-read display to monitor information from remote equipment, through an intuitive graphical user interface.


NAV data



227		0.650+		73.7	
HDG	T(°)	XTE	(nm)	Total 0	(g)
11	15	18	3.7	49.	40
Depth	(ft)	SOG	(kn)	W Temp	(°F)


SOG





Roll & Pitch





CAN bus


Heading





Wind





Rate of Turn





What is CAN bus?

CAN bus is a communication protocol that shares multiple data and signals through a single backbone cable. You can simply connect any CAN bus devices onto the backbone cable to expand your network onboard. With CAN bus, IDs are assigned to all the devices, and the status of each sensor in the network can be detected. All the CAN bus devices can be incorporated into the NMEA2000 network.

Customizable Split-Screen Presentation

You can customize the view to display the information in the format that works best for you. The RD-33 allows you to split the

screen in up to six separate segments and provides graphical or numerical representations of environmental sign changes to facilitate navigation.



DIENUI : Cancel/Back (ENT) : Ente

118 18.9 49.78
1225 0.550+ 72.9

6-way split

Full screen

SPECIFICATIONS OF

GENERAL

Screen Size

4.3" color LCD

Effective Display Area

95.04 (W) x 53.85 (H) mm

Pixel Number

480 (V) x 272 (H) pixels

Display Style

1/2/3/4 data, Highway, Graph, Alphanumeric, 6-way split

Display Mode

Nav data, Highway, Heading, Speed, Depth Graph, Graph, Layline, STW, SOG, RPM, Rudder, Wind angle, Airtemp, Humid, Roll pitch, ROT, Battery, Engine temp, Oil pressure, Oil temperature, Coolant pressure, Trim, Watch

INTERFACE

Ports

NMEA0183 (ver. 1.5, 2.0, 3.0): 1, CAN bus: 2 (male/female)

Input

NMEA0183

APB BWR BWC CUR DBT DPT DBS DBK GLL GGA GNS GTD GLC HDT HDG HDM MTW MDA MWV RSA RMA RMB RMC ROT VHW VBW VTG VWT VWR VDR XTE ZTG ZDA PFEC, Gpatt (Pitch & Roll)

059904 060928 061184 126208 126720 126992 126996 127245 127250 127251 127257 127258 127488 127489 127493 127497 128259 128267 128275 129025 129026 129029 129033 129283 129284 1300052 130306 130310 130311 130577 130821

Output

NMEA0183

DPT, VHW, RMC, MWV, HDT, HDG, XTE, MTW, RSA, VTG

059392 059904 060928 061184 126208 126464 126720 126996 126992 127245 127250 128259 128267 129026 129029 129283 129284 130306 130311 130821 130822 130823

POWER SUPPLY 15 VDC: LEN6 (CAN bus)

12-24 VDC: 0.2-0.1 A (Non CAN bus)

ENVIRONMENT

-15°C to +55°C **Temperature**

Waterproofing **IP56**

EQUIPMENT LIST

Standard

1. Display unit RD-33 with 6m cable 1 unit 2. Standard spare parts and installation materials

Option

1. Junction box FI-5002

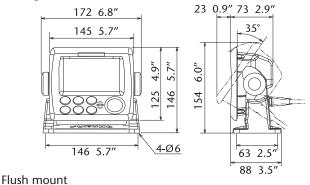
2. Cable assembly FI-50-CHAIN 0.3/1/5/10/20 m 3. Cable assembly M12-05BM+05BF 1/2/6 m 4. Cable assembly MJ-A6SPF0003 2/5/10/15 m

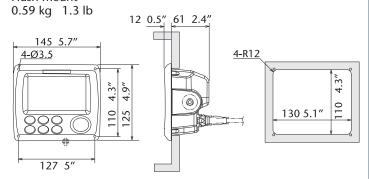
OFFICIAL NAME OF THE EQUIPMENT

Remote Display RD-33

Display Unit RD-33

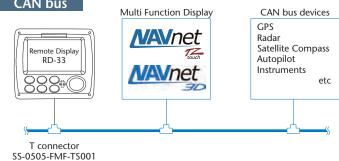
0.70 kg 1.54 lb

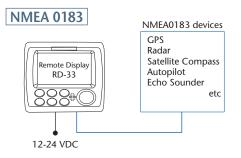




All brand and product names are registered trademarks. trademarks or service marks of their respective holders

INTERCONNECTION DIAGRAM CAN bus





For further info, contact your local distributor option or local supply

SPECIFICATIONS SUBJECT TO CHANGE WITHOUT NOTICE PLEASE READ MANUAL BEFORE USING THE UNIT

FURUNO ELECTRIC CO., LTD.

Beware of similar products

FURUNO U.S.A., INC.

FURUNO PANAMA S.A.
Republic of Panama | www.furuno.com.pa

FURUNO (UK) LIMITED

FURUNO NORGE A/S Norway | www.furuno.no

FURUNO DANMARK A/S

FURUNO SVERIGE AB

FURUNO FINLAND OY

FURUNO DEUTSCHLAND GmbH any | www.furuno.de

FURUNO POLSKA Sp. Z o.o.

FURUNO FRANCE S.A.S.

FURUNO ESPAÑA S.A. FURUNO ITALIA S.R.L.

FURUNO HELLAS S.A. FURUNO (CYPRUS) LTD FURUNO SHANGHAI CO., LTD.

FURUNO CHINA CO., LTD. FURUNO KOREA CO., LTD

FURUNO SINGAPORE

PT FURUNO ELECTRIC INDONESIA

FURUNO ELECTRIC (MALAYSIA) SND. BHD.

A-2209LB Catalogue No. CA000001719