
# **GPS/WAAS COLOR CHART PLOTTER**





















# Smart Features for Effortless, Faster, and **More Intuitive Usage**

The GP-3700 is the new high performance color GPS/WAAS Chart Plotter and the GP-3700F is our GPS/WAAS Chart Plotter/Echo Sounder combination unit. Both incorporate the easy-to-use interface from the GP-3500, while adding new enhancements and features. With a variety of innovative functions, short-cut control keys and a 12.1-inch IPS screen that provides clear visibility, the GP-3700 series lets you immediately grasp a situation surrounding your vessel. Large storage capacity for track points, buoy points and marks/lines makes it a perfect solution for long term fishing operations.



### 1 User customizable keys

User customizable keys allow you to create short-cuts to menus. Customize menus before you leave the dock for faster, effortless and more intuitive operation. A screen shot function allows you to look back at past data and status when you return from your trip.

### 2 12.1 inch large display

The larger IPS LCD screen, which features a distinctively clear and wider viewing angle, gives you excellent readability.

### 3 Huge storage capacity

The GP-3700 series is capable of storing up to: 30,000 own ship track points, 10,000 TT/AIS/consort/GPS buoy points, 30,000 mark/lines, and can record way points and routes.

### 4 A variety of display modes

The GP-3700 series provides and displays navigation data in a wide variety of modes. All the display modes can be switched by tapping "DISP" key. Plotter, Compass, Satellite information and Fish Finder\* are able to be chosen and customized as you like.


\*Compared to GP-3500/3500F

### **5** UNDO/REDO functions

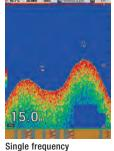
The "UNDO" key lets you go back one operational step of deleting and drafting your marks and lines with a single press of a key. While the "UNDO" key works as going back your operation, the "REDO" function recovers your last operation. The "REDO" function can be set from the direct function key menu.


### 6 Easy-access USB port

USB flash drive (local supply) can be connected to the front panel. Stored data can be used for retrofit, review for the service, and record of your navigation marks.



Plotter and low frequency



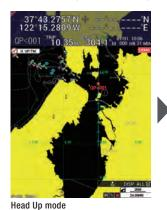



**Dual frequency** 



## A variety of orientation modes

The GP-3700 series has Head Up, North Up, Auto Course Up, Course Up, Go To Up, and Specified Direction Up display modes. Specified Direction Up mode is a target-oriented navigation map, allowing the map to remain vertical in the derection of the target. You can choose the desired display mode to suit operational needs.





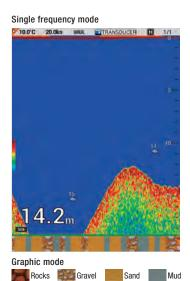
Specified Direction Up mode

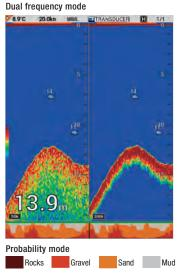
### Scroll-Back \*for GP-3700F

By scrolling back the history on the Fish Finder screen, you can find the fishing ground/fish targets again and drop a mark, so that you can plot a course back to that area.



## ACCU-FISH™ and Bottom Discrimination System \* for GP-3700F





ACCU-FISH

#### **ACCU-FISH**

Individual fish size is calculated from echo strength. ACCU-FISH™ can detect fish sizes of 10 to 199 cm, at depths of 2 to 100 m.

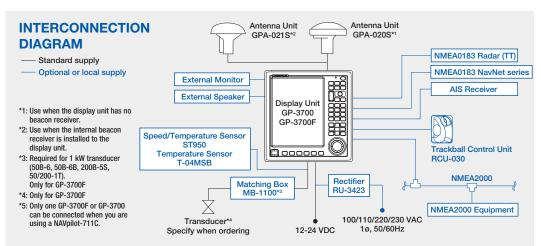


#### **Bottom Discrimination System**

Bottom Discrimination feature enables the fish finder to indicate if a major component of the seabed is detected in rocks, gravel, sand or mud.

#### \*Notes:

- Use at a depth of 5 m 100 m.
- Use transducer in transom mount or thru-hull mount.
- To show a consistent display of the actual bottom, set the range display of the fish finder screen to "auto".
- Enter the ship's draft value.
- Use a ship speed of 10 kn or less.
- In some instances, bottom component indicated on the display may differ from its actual bottom structure.



### **™ GP-3700/3700**F

#### **SPECIFICATIONS**

1. DISPLAY UNIT

Display 12.1-inch IPS color I CD, 246 x 184.5 mm

Display resolution 600 (H) x 800 (V), SVGA Usable area 85° latitude or below

Display mode Plotter, Compass, Satellite information, Fish finder\* \*GP-3700F only

2. GPS/ SBAS (WAAS/EGNOS/MSAS) RECEIVER

Receiving channels GPS: 12 channels, 12 satellites, parallel tracking

Rx frequency SBAS: 2 channels Rx code GPS: 1575 42 MHz

Position accuracy GPS: not exceeding 10 m, (2drms, HDOP≦4)

DGPS: not exceeding 5 m, (2 drms) optional kit required

SBAS: not exceeding 7 m, (2 drms)

Position-fixing time 90 s approx. Position update interval

3 PLOTTER

Effective projection area 0.025 to 1,024 NM (at equatorial area)

Memory capacity 990,000 points (recording memory 1 block + storage 10 block)

Memory capacity per one memory block Maximum display points

Own ship's track: 30,000 pts 3 000 nts Mark/ line: 30,000 pts 3.000 pts

Other ship's track

-TT: 10,000 pts 1,000 pts -AIS: 10.000 pts 1.000 pts -GPS buoy: 10,000 pts 1.000 pts 3,500 points with comment (QP 35 points)

Waypoint

Route 200 routes and 1 simple route with 100 waypoints each

Cartography ManMedia Vector Chart

4. SOUNDER (for GP-3700F only)

Transmit frequency 50/200 kHz Output power 600 W or 1 kW

Display range Range: 5 to 1,200 m, Shift: 0 to 1,200 m

Extension mode Marker zoom, Bottom zoom, Bottom lock, Bottom discrimination

Picture advance

5. INTERFACE

Number of ports

IEC61162-1 (NMEA) 3 ports. NMEA0183 V1.5/2.0/3.0/4.1, 4800/38400 bps

I AN 1 port, Ethernet 100base-TX

USB 2 ports, USB2.0, Type-A (for control unit connection/ maintenance)

NMEA2000 External speaker 1 port, 5W/4 ohm External video output 1 port, Analog VGA

Contact closure BK: 1 port, Event switch: 2 ports

Data Sentense

Output

Input ALR, BLV, CRQ, CUR, DBK, DBS, DBT, DPT, GGA, GLL, GNS, HDG,

HDM, HDT, MSK, MTW, MWV, RMA, RMB, RMC, TLL, TTM, VDM,

VHW, VTG, VWR, VWT, THS, VDR, ZDA

AAM, APB, BOD, BWC/BWR, DBT/DPT, DTM, GGA, GLL, GNS,

GSA, GSV, GTD, HDG, HDT, MSK, MSS, MTW, MWV, RMA, RMB, RMC, RTE, THS, TLL, TTM, VHW, VTG, WPL, XTE, ZDA

NMEA2000 PGN

Input 059392/904. 060928. 126208/464/996. 127237/250, 129538/539, 130577

Output 059392/904, 060928, 126208/464/992/993/996, 127258, 128267/275, 129025/026/029/033/283/284/285/538/539

6. ENVIRONMENTAL CONDITIONS

Ambient temperature

-25°C to +70°C Antenna unit Display unit -15°C to +55°C

Degree of protection

Antenna unit IP56 Display unit IP22

7. POWER SUPPLY 12-24 VDC GP-3700 2 5-1 3 A

GP-3700F 2.8-1.5A

#### **EQUIPMENT LIST**

1. Display Unit GP-3700/3700F 1 unit 2. Antenna Unit GP-020S 1 unit 3. Antenna Cable 15m 4. Installation Materials and Standard Spare parts

2. Options

1. TrackBall Control Unit RCU-030

2. Internal DGPS Beacon receiver kit OP14-80

3. Display flushmount, F/Flushmount OP14-83

4. Antenna cable assembly 30/40/50 m

5. Joint box TL-CAT-L12

6. LAN cable assembly

7 Cable assembly

8. MJ cable assembly

MJ-MJ-A3SPF0013-035C (5A)

### 3. Transducer and Triducer options

#### 600 W

520-5PSD (Plastic thru-hull), 520-5MSD (Bronze thru-hull), 520-5PWD (Plastic transom) 525ST-MSD (Bronze thru-hull w/speed/temp sensor), 525ST-PWD (Plastic transom speed/temp sensor) 520-PLD, 525T-BSD, 525T-PWD, 525T-LTD/12, 525T-LTD/20, SS60-SLTD/12, SS60-SLTD/20

9. Power BOX

ST950

10 Rectifier RU-3423

11. Speed/Water temperature

13. Innerhull kit 22S0191

14. Antenna mounting base

12. Temperature sensor ST-04MSB

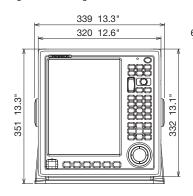
15. Mast mounting bracket CP20-01111

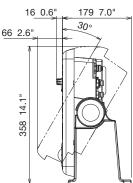
1 kW (Optional matching box MB-1000 required)

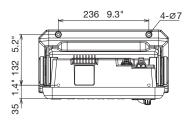
50B-6, 50B-6B, 200B-5S, 50/200-1T, 526TID-HDD

#### **DISPLAY UNIT**

**GP-3700F** 4.8 kg 10.6lb GP-3700 4.6 kg 10.1lb

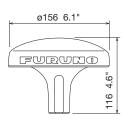






#### **Antenna Unit**

GPA-020S (for GPS) 0.32 kg 0.71 lb **GPA-021S (for DGPS)** 0.52 kg 1.15 lb



Beware of similar products

All brand and product names are registered trademarks. trademarks or service marks of their respective holders.

SPECIFICATIONS SUBJECT TO CHANGE WITHOUT NOTICE

FURUNO ELECTRIC CO., LTD. **FURUNO U.S.A., INC. FURUNO PANAMA S.A.** 

**FURUNO (UK) LIMITED FURUNO NORGE A/S** 

**FURUNO DANMARK A/S FURUNO SVERIGE AB** 

**FURUNO FINLAND OY** FURUNO POLSKA Sp. Z o.o. **FURUNO DEUTSCHLAND GmbH** 

**FURUNO ESPAÑA S.A. FURUNO ITALIA S.R.L. FURUNO HELLAS S.A. FURUNO (CYPRUS) LTD** 

**FURUNO FRANCE S.A.S.** 

FURUNO SHANGHAI CO., LTD. **FURUNO CHINA CO., LTD. FURUNO SINGAPORE** PT FURUNO ELECTRIC INDONESIA

**FURUNO ELECTRIC (MALAYSIA)** SND. BHD. Malaysia | www.furuno.my

Catalogue No. CA000002013