

GPS/WAAS CHART PLOTTER with built-in CHIRP FISH FINDER

Model GP-1871F

Model GP-1971F





























> Convenient and intuitive slide-out menus

The GP-1871F/1971F smart interface, inherited from the NavNet TZtouch2, features slide-out menus containing all the tools and data you need to be in total control.



Display modes customization

Customize your display modes and create the perfect combination to fit your individual needs.

Easy screenshot!

Tap the display with two fingers to capture a screenshot that will be saved directly to your micro SD card.

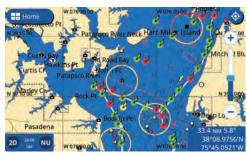


Chart Plotter (with internal GPS antenna)

Detailed Chart with C-MAP 4D compatibility



By using the incredibly rich C-MAP 4D charts, the GP-1871F/1971F delivers highly precise data that features plenty of useful information, such as relief vectors, tidal streams and marine plans, considerably enhancing your navigational awareness.



C-MAP Chart data



Chart Plotter with instruments panels

Autopilot controls



Chart Plotter with NAVpilot controls



Via the CAN bus network interface, The NAVpilot-300 and NAVpilot-711C can be connected to the GP-1871F and GP-1971F and controlled directly from the Chart Plotter.

> C-Map C-Weather

C-Weather data can be downloaded from C-map.com providing Wind, Wave, Weather, Humidity and Temperature information.

> Plotter with AIS symbols

When connected to an AIS receiver, the GP-1871F/1971F will display the latest AIS data and provide vessel information.

Various display modes

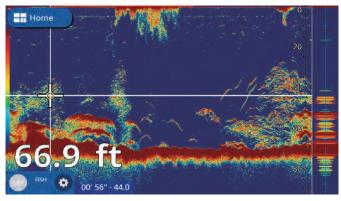
Including Shaded reliefs, 3D and Satellite views.

Built-in CHIRP Fish Finder

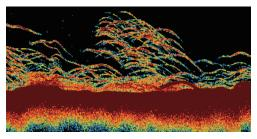


▶ Unmatched detail with TruEcho CHIRP™

*Requires connection to a CHIRP transducer



Fish echoes displayed with a CHIRP transducer



The high level of detail available with TruEcho CHIRP™ technology helps to distinguish fish schools, even when close to the sea bed.

Fish can be observed with a very high resolution and are displayed in a distinct boomerang shape. The clear presentation marks individual game fish and bait fish, even when tightly schooled together.

> ACCU-FISH™ and Bottom Discrimination with RezBoost™

*Requires connection to a compatible CW Dual-Frequency transducer

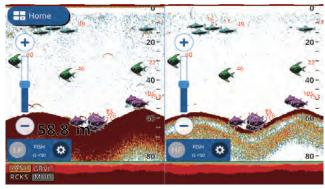
With FURUNO's RezBoostTM data processing technology, fish schools and echoes are shown with high resolution while you can assess fish size and bottom composition thanks to ACCU-FISHTM and Bottom Discrimination functions.

Additionnaly, ACCU-FISH $^{\text{TM}}$ icons and colors can be freely customized according to the size and depth of the targeted fish.







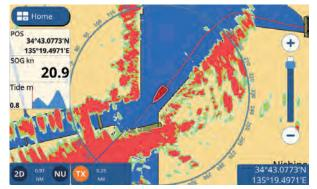


ACCU-FISH™and Bottom Discrimination with RezBoost™

Wireless Radar Connection

DRS4W 1st Watch Wireless Radar

The GP-1871F and GP-1971F are connectable to the 1st Watch Wireless Radar (Output Power 4 kW) giving your Chart Plotter a major upgrade in accuracy and safety.



Radar overlay mode



Wireless connection Between DRS4W and GP-1871F and GP-1971F

SPECIFICATIONS OF Model GP-1871F/GP-1971F

GPS/WAAS

Receive Type GPS 72 channels WAAS 1 channel

Receiving Frequency L1(1575.42 MHz) Time to First FIX 100 s approx. (cold start)

Tracking Velocity 999 kn

SBAS(Satellite-based Augmentation System)

WAAS, EGNOS, MSAS C-MAP 4D

Electronic Chart

ACCURACY

GPS:10 m Max. WAAS: 5 m Max. Internal Antenna

MSAS: 7.5 m Max

DISPLAY

GP-1871F: 7" Wide Color TFT LCD Type GP-1971F: 9" Wide Color TFT LCD

Screen Size GP-1871F: 154 x 85 mm GP-1971F: 199 x 113 mm Screen Resolution WVGA 800 x 480 pixels

Screen Brightness 1000 cd/m² (typical) Language English (US & UK), French, Spanish, German, Italian, Portuguese, Danish, Swedish,

Norwegian, Finnish, Greek, Japanese, Display Modes Chart Plotter, Fish Finder, Radar*1, AIS*2,

Instruments*3 (Nav Data, Engine, Wind, Fuel

tank, Autopilot*4, etc.), GPS status *1: Connection to the 1st Watch Wireless Radar DRS4W required

*2: Connection to AIS sensor required *3: Connection to external sensors required *4: Connection to the FURUNO NAVpilot-300

or 700 series required

Memory Capacity 30,000 points for ship's track and waypoints

1,000 planned routes

(Max. 50 points per route) 5,000 quickpoints

FISH FINDER

CW: 50/200 kHz, CHIRP: 40 to 225 kHz Frequency Transducer 300 W or 600 W or 1 kW (Transducer dependent) Range 5-1,200 m, shift: 0-500 m

 $\label{eq:trueEcho} \textit{CHIRP}^{\textit{TM}*}, \textit{RezBoost}^{\textit{TM}**}, \textit{ACCU-FISH}^{\textit{TM}**},$ Modes Bottom Discrimination**, Auto gain (Fishing/Cruising). Manual gain, A-Scope, Marker Zoom, Bottom Zoom,

Bottom Lock

CHIRP dedicated transducer required.

** Dual frequency compatible transducer

Picture Advance 8 steps: x4, x2, 1/1, 1/2, 1/4, 1/8, 1/16, stop

WIRELESS LAN

2.4 to 2.472 GHz (1 to 13 channels), Frequency

IEEE802.11b/g/n

Security WAPI, IEEE802.11i advanced security

1 Port

INTERFACE

NMEA0183

* Software version 1.1 or later Interface(NMEA0183) Input

DBT, DPT, DSC, DSE, GGA, GLL, GNS, HDG, HDT, MTW, MWV, RMC, ROT, RSA, THS, TLL,

VHW, VTG, ZDA, PFEC

(GPatt/SDmrk/SDtbd/SDtfl/pireq)

Output AAM, APB, BOD, BWR, DBT, DPT, GGA, GLL,

GNS, GSA, GSV, GTD, HDG, HDT, MTW, MWV, RMB, RMC, RTE, THS, TLL, VHW, VTG,

WPL, XTE, ZDA, PFEC (SDmrk/SDtbd/SDtfl/pidat)

NMFA2000 1 Port

126992, 127245, 127250, 127251, 127258, Interface(CAN bus) Input 127488, 127489, 127493, 127497, 127505,

128259, 128267, 128275, 129025, 129026, 129029, 129038, 129039, 129040, 129041, 129284, 129285, 129538, 129540, 129793, 129794, 129798, 129808, 129809, 129810, 130306, 130310, 130311, 130312, 130313, 130314, 130316, 130577, 130830, 130831,

130832, 130880

Output 126992, 127245, 127250, 127251, 127257,

127258, 127505, 128259, 128267, 128275, 129025, 129026, 129029, 129033, 129283, 129284, 129285, 130306, 130310, 130312, 130316, 130830, 130831, 130832

2 Slots, up to 32 GB (SD, SDHC Supported)

Micro SD Card Slot **ENVIRONMENT**

Temperature -15°C to +55°C

IP56 Waterproofing

POWER SUPPLY

GP-1871F: 12-24 VDC, 1.0-0.5 A GP-1971F: 12-24 VDC, 1.0-0.5 A

EQUIPMENT LIST

Standard

Display Unit (GP-1871F or GP-1971F) Installation Materials and Spare Parts

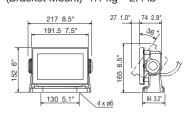
Option

Option list on www.furuno.com

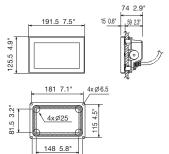
Compatible transducers on www.furuno.com

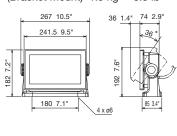
GP-1871F Display Unit

(Bracket Mount) 1.1 kg 2.4 lb



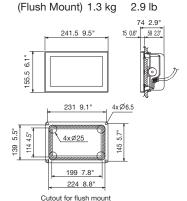
(Flush Mount) 0.9 kg 2.0 lb





3.3 lb (Bracket Mount) 1.5 kg

GP-1971F Display Unit



174 6.9" Cutout for flush mount

Beware of similar products

All brand and product names are registered trademarks, trademarks or service marks of their respective holders.

SPECIFICATIONS SUBJECT TO CHANGE WITHOUT NOTICE

FURUNO ELECTRIC CO., LTD. FURUNO U.S.A., INC. **FURUNO PANAMA S.A. FURUNO (UK) LIMITED FURUNO NORGE A/S**

FURUNO DANMARK A/S FURUNO SVERIGE AB FURUNO FINLAND OY FURUNO POLSKA Sp. Z o.o. **FURUNO DEUTSCHLAND GmbH** **FURUNO FRANCE S.A.S. FURUNO ESPAÑA S.A. FURUNO ITALIA S.R.L. FURUNO HELLAS S.A**

FURUNO (CYPRUS) LTD

FURUNO SHANGHAI CO., LTD. **FURUNO CHINA CO., LTD. FURUNO KOREA CO., LTD**

FURUNO SINGAPORE

PT FURUNO ELECTRIC INDONESIA **FURUNO ELECTRIC (MALAYSIA)** SND. BHD.

> D-2210I B Catalogue No. CA000001672