FURUNO

SATELLITE COMPASS



AMAZING MULTI-GNSS SATELLITE COMPASS™



Utilizing four separate GNSS Antennas for the ultimate in responsiveness, the SCX-20 and SCX-21 set a new standard for reliable and accurate heading for all of your marine electronics.

Traditionally, a Satellite Compass™ calculates heading using one baseline between two antennas; the SCX-20/21's four antennas can calculate heading information using any one of the six baselines drawn between the four antennas.

ANTENNA 4

ANTENNA 3

The unprecedented quad-antenna design of the SCX-20 and SCX-21 makes them capable of calculating extremely accurate heading, pitch, roll, and heave information. They are the perfect heading solution for complex vessel installations where the view of satellites may sometimes be obstructed.





The SCX-20 is a perfect companion unit for the NAVpilot-300.

The SCX-20 and SCX-21 are designed with simplicity in mind and can be mounted virtually anywhere on the vessel.

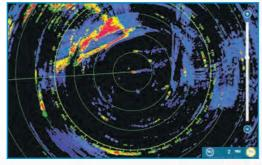
RADAR ECHO TRAIL ZIG-ZAG DOMINATION

TESTED. PROVEN. SUPERIOR.

When connected to Furuno SCX-20/21, the Radar's echo trails hold steady and clearly depict an accurate echo trail thanks to the SCX-20/21's amazing accuracy.

FURUNO SCX-20/21

Company A



Company A's satellite compass fails to uphold a steady heading, making echo trails virtually unintelligible.

Company B's heading accuracy fluctuates by +/- 3° with a slower update, causing an echo trail that has a wide zig-zag pattern.



Company C

Company C's heading accuracy fluctuates by +/- 5° with a faster update, causing an echo trail that is indistinguishable and confusing.

MORE ACCURATE

SCX-20/21 < COMPANY B < COMPANY C < COMPANY A

LESS ACCURATE

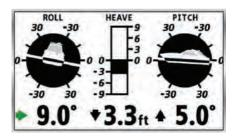
RELAY CRITICAL DATA

Effortlessly connect with existing Furuno systems in order to elevate your awareness of own vessel and the surrounding area by displaying critical information across several products including NavNet TZtouch MFD's, NAVpilot-300, FI-70, and GP-39! Initial setup can be done from NavNet series MFD, NAVpilot-300 and GP-39.






- 3-Axis Speed
- Pitch, Roll, Heave
- Rate of Turn (RoT)
- Heading (HDG)









EXPERIENCE SUPERIOR ACCURACY

The SCX-20 and SCX-21 enhance the performance of onboard equipment such as Radar, Fish Finders, Sonar, and Autopilots. Accurate heading information empowers your NAVpilot to keep a better course, saving time, fuel, and money on every voyage; meanwhile, precise pitch, roll, and heave information stabilizes the display for many Furuno Fish Finders and Sonars, allowing for an accurate presentation even in the roughest of seas.

RADAR/PLOTTER

True echo trails are available when the SCX-20 or SCX-21 is connected to your Furuno Radar, helping to determine own ship's movement as well as the movement of other vessels. Accurate speed and heading data ensures that target trails are displayed smoothly and accurately, without the jagged, zig-zag appearance common to compasses with a higher degree of deviation.


FISH FINDER

Even in heavy seas, accurate heave compensation from SCX-20 or SCX-21 enable Fish Finders such as the FCV-1150 or NavNet TZtouch/TZtouch2/TZtouch3 to show you an unwavering presentation of the seabed, without the undulations caused by sea conditions.

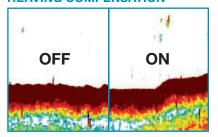
SONAR

Accurate pitch and roll information allows Furuno Sonar systems to display a steady image on the screen, even in foul weather.

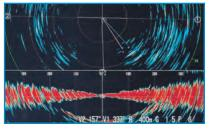
TRUE MOTION TARGET TRAILS



HEAVING COMPENSATION



PITCH & ROLL COMPENSATION



5CX-20/21 SATELLITE COMPASS

- Perfect for NavNet TZtouch MFD, NAVpilot-300, and WASSP installations
- Outputs accurate Time, Position, Heading, COG/SOG, ROT, Roll/Pitch/Heave 3-Axis Speed, Air Temperature and Air Pressure data
- Unprecedented heading accuracy for Radars, Sonars, and Navigation
- Utilizes four Multi GNSS (GPS, QZSS, GLONASS, Galileo) antennas
- 1.0 degree heading accuracy, 0.02 knot speed accuracy

FURUNO SCX-20/21 HEADING DEVIATION -20 ROLL -40 -60 **COMPANY A COMPANY B**







NMEA2000

INTERCONNECTION DIAGRAM

GENERAL

Frequency 1575.42 MHz (GPS/Galileo/QZSS/SBAS)

1602.5625 MHz (GLONASS)

Tracking Code C/A (GPS/QZSS/SBAS), E1B (Galileo), L10F (GL0NASS)
Attitude Heading/Roll/Pitch: 1.0° rms (static) 0.5° rms (dynamic)

Timing (1PPS) Accuracy: 50µs (SCX-21 only)

Settling Time 60 seconds approx.

Position Accuracy

GPS: 5m approx. (2 drms, HDOP < 4) MSAS: 4m approx. (2 drms, HDOP < 4) WAAS: 3m approx. (2 drms, HDOP < 4)

Position Fix Time 50 seconds approx.

Update Interval

Attitude: 50 Hz MAX Position: 10 Hz MAX

Ship Speed Accuracy

SOG: 0.02 kn rms (tracking satellites 5 or more)

0.2 kn rms (tracking satellites 3 or more)

VBW: 0.02 kn rms (tracking satellites 5 or more, at antenna position)

 $0.08\ kn\ rms\ (tracking\ satellites\ 5\ or\ more,\ at\ another\ position)$ $2.0\%\ of\ ship's\ speed\ or\ 0.2\ kn,\ whichever\ is\ greater\ (tracking\ ship)$

satellites 3 or 4)

Pressure 850 to 1100 hPa (temp range: 0° C to $> 50^{\circ}$ C), \pm 1.0 hPa (offset

adjustment)

Temperature $-20^{\circ}\text{C to} > 55^{\circ}\text{C}$ (relative wind: $\geq 4 \text{ kn}$), $\pm 2.0^{\circ}\text{C}$ (offset adjustment)

POWER SUPPLY

Standard: 12-24 VDC: 0.2-0.1 A (4 LEN @ 9 VDC)

INTERFACE

Ports

SCX-20: 1 Port NMEA2000

Input 059392/904, 060160/416/928, 061184, 065240, 126208/720,

130847

Output 059392/904, 060928, 061184, 065280, 126208/464/720/992/993/

996/998, 127250/251/252/257/258, 129025/026/029/538/539/540,130310/312/314/316/577/578/816/817/818/819/822/823,

130833/834/842/843/845/846/847 3 Ports NMEA0183, Tx 3 Ch, Rx 2 Ch

1 Port PPS, RS-485, rising edge detecting

Data Sentences

SCX-21:

Input: AAM*, APB*, BOD*, BWC*, BWR*, RMB*, TLL*, XDR, XTE*
Output: AAM*, APB*, BOD*, BWR*, DTM, GGA, GLL, GNS, GSA, GSV, HDG,

HDT, HRM, POS, RMB*, RMC, ROT, THS, TLL*, VBW, VTG, XTE*, ZDA

 ${\sf GPatt,\,GPhve,\,GPimu,\,pidat,\,SDmrk^*,\,GPmsv,\,hdcom}$

P Sentences *: GP-39 REQUIRED ENVIRONMENTAL CONDITIONS

Ambient Temperature: -25°C to +55°C (storage: -30°C to 70°C)

Relative Humidity: 95% or less at +40°C

Degree of Protection: IP56

EQUIPMENT

Cable Assembly SCX-20: FRU-NMEA-PMMFF cable (6m)

SCX-21: FRU-CF-F cable (15m) SCX-20: Roof or Pole Mount SCX-21: Pole Mount ONLY

Standard SCX-21: Pole Mount ONLY
Optional Supply Installation materials, spare parts

Interface Unit:

SCX-20: FI-70 SCX-21: GP-39

NMEA2000® Network Configuration: KEY: T-connector Standard Option SCX-20 **NavNet Series** FI-70 NAVpilot-300 NMEA0183 Network Configuration: Radar SCX-21 GP-39 Autopilot Video Plotter DRX **Current Indicator** Scanning Sonar (WASSP) PC w/ Converter NMEA0183 TD x3 RD x **UNIT DIAGRAMS** SCX-20 w/ roof mount 1.4 kg (3.0 lbs) AIR VENT (BOTTOM) <u>20-040-</u>1108 GASKET 3-M5 BINDING SCREWS 4 - Ø7 FIXING HOLES 20-040-1107 ROOF MOUNT PEDESTAL OR25 CABLE ENTRY SCX-20 w/o mount 1.0 kg (2.2 lbs) ØR25 CABLE ENTRY AIR VENT (BOTTOM) 090±0.5 NAMEPLAT BOW MARK CABLE CONNECTO ROW MARK <u>3 -</u> Ø6 FIXING HOLES <u>Antenn</u>a Unit PI ATFORM DETAIL FOR A (SCALE: 1/1) SCX-20/21 w/ pole mount 1.2 kg (2.64 lbs) AIR VENT (BOTTOM) NAMEPLA BOW MARK <u>3-M5</u> Fixing Holes <u>1-14 UN</u>S 1B 20-040-1105 ANTENNA FIXTURE VIEW A 20-040-1118(T5) LOCK NUT

FURUNO ELECTRIC CO., LTD.
Japan www.furuno.com
FURUNO U.S.A., INC.
U.S.A. www.furunousa.com
FURUNO PANAMA S.A.
Republic of Panama www.furuno.com.pa
FURUNO (UK) LIMITED
U.K. www.furuno.couk
FURUNO NORGE A/S
Norway www.furuno.no

FURUNO DANMARK A/S
Denmark www.furuno.dk
FURUNO SVERIGE AB
Sweden www.furuno.se
FURUNO FINLAND OY
Finland www.furuno.fi
FURUNO POLSKA Sp. Z o.o.
Poland www.furuno.pl
FURUNO DEUTSCHLAND GmbH

Germany www.furuno.de

FURUNO FRANCE S.A.S.
France www.furuno.fr
FURUNO ESPAÑA S.A.
Spain www.furuno.es
FURUNO ITALIA S.R.L.
Italy www.furuno.it
FURUNO HELLAS S.A.
Greece www.furuno.gr
FURUNO (CYPRUS) LTD
Cyprus www.furuno.com.cy

FURUNO SHANGHAI CO., LTD.
China www.furuno.com/cn
FURUNO CHINA CO., LTD.
HORONG www.furuno.com/cn
FURUNO KOREA CO., LTD
Korea

Korea
FURUNO SINGAPORE
Singapore www.furuno.sg
PT FURUNO ELECTRIC INDONESIA

FURUNO ELECTRIC (MALAYSIA) SDN. BHD. Malaysia www.furuno.com/my

Catalog No. CA000001660

B-2210LB

BEWARE OF SIMILAR PRODUCTS

All brand and product names are trademarks, registered trademarks, or service marks for their respective holders SPECIFICATIONS SUBJECT TO CHANGE WITHOUT NOTICE